

# Climate adaptation on a metropolitan scale

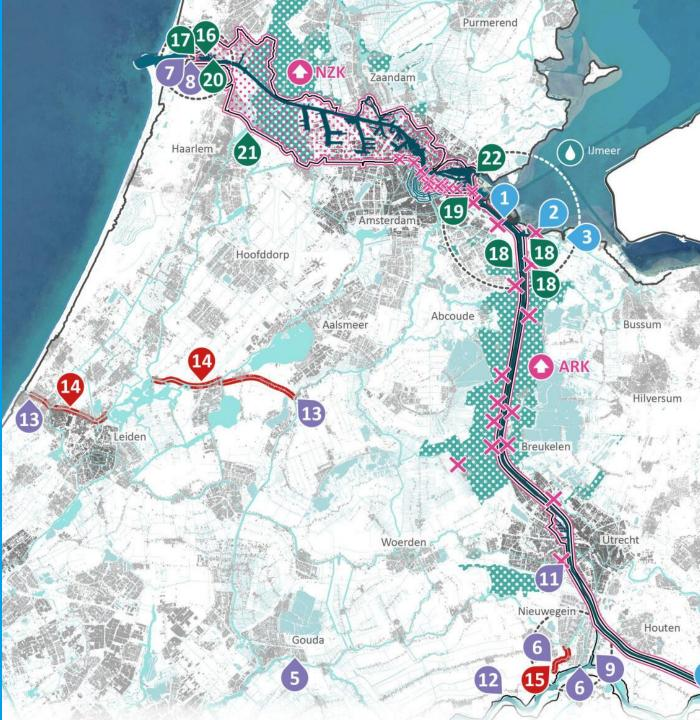
Webinar METREX

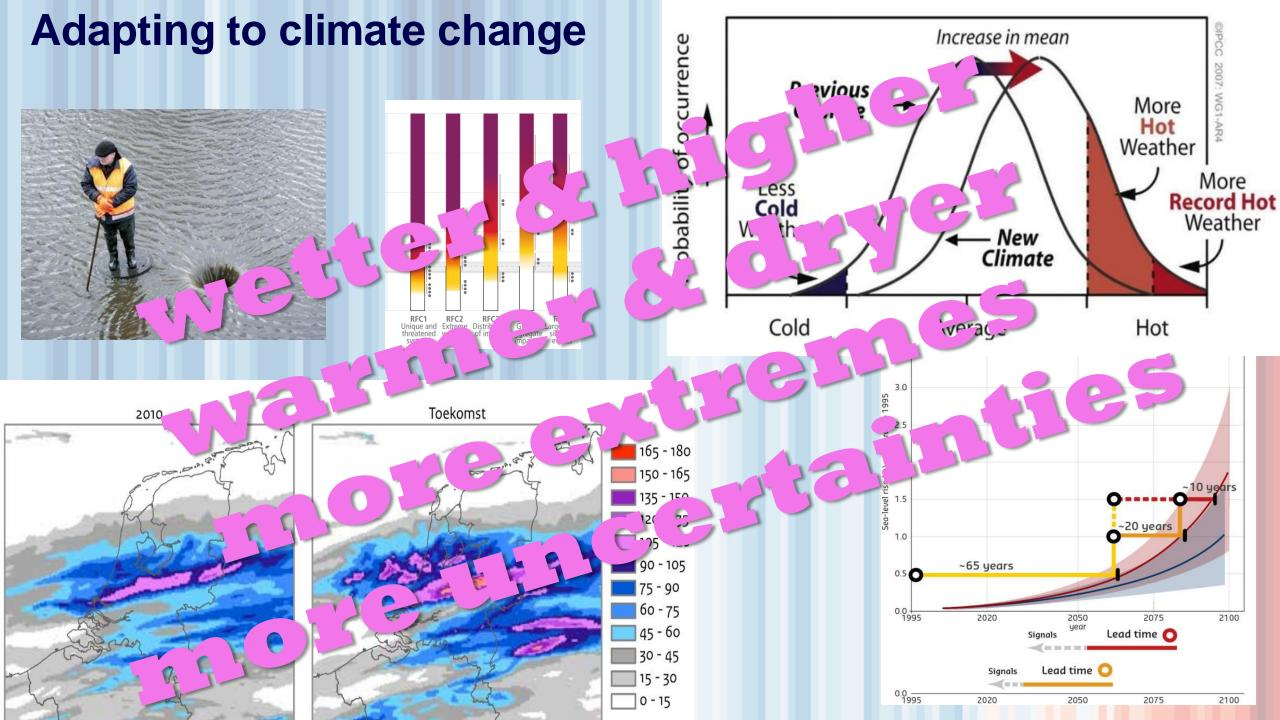
March 5th 2025

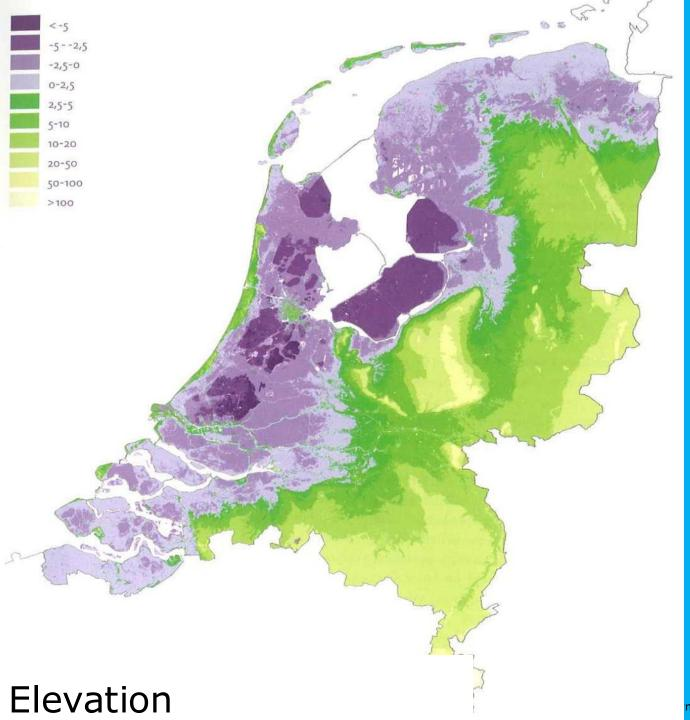
Kasper Spaan

Policy developer Climate adaptation

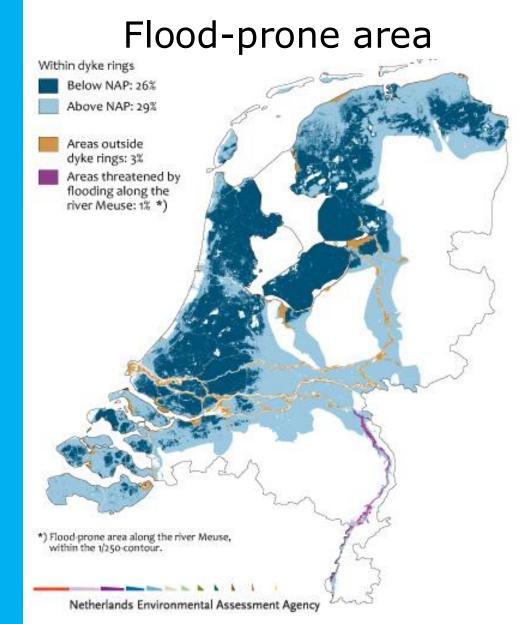
Waterschap amstel gooi en vecht







#### The Netherlands



#### Amsterdam Metropolitan Area (AMA / MRA)

ortugal Spain

- 2 provinces
- 30 municipalities
- Transport Authority Amsterdam

France

- 4 water authorities
- Million and nia & Herz. Serbia



### Tilting the map (Dutch Delta)

**18 million people** 

1/3 = 9 million people under sealevel

2/3 of our BNP



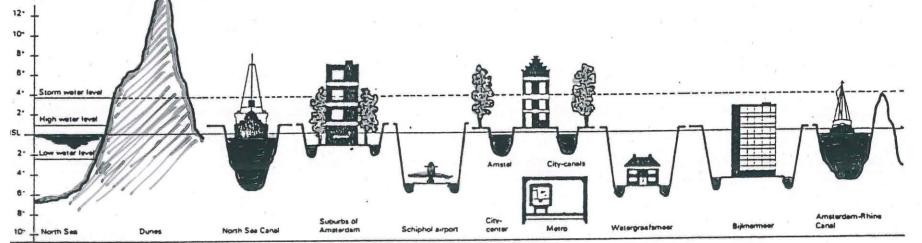
## Traditional public water management

Dikes, pumps, sluices and surge barriers



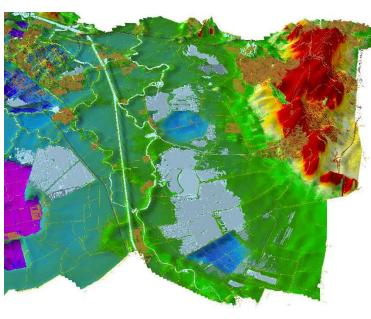
1255

### Water management in a region below sealevel









waterschap amstel gooi en vecht

## Water governance in The Netherlands





21 Water boards

10 Drinking water supply companies

12 Provincial authorities and342 Local authorities

waternet waterschap amstel gooi en vecht gemeente amsterdam + National legislation and directives+ European legislation

Distributed and layered responsibilities Functional and general democracy European - National – Provincial - Regional - Municipal

### Merging in the water sector



#### 21 regional water authorities



1950: 2600 regional water boards



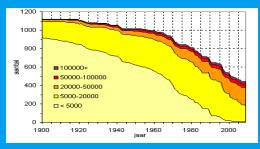
#### 10 drinking water companies



1935: > 200 drinking water companies



#### 342 municipalities



1900 >1100 municipalities

### **OESO-study 2014**

**OECD Studies on Water** 

in the Netherlan

Nate

25

Water Governance

The Netherlands has an excellent track record:

- Sophisticated coherence between technical
- Robust and adaptive institutions Flexible and evolv

  - Obvious
  - S Nateria Sustainable

**Waterschap** amstel gooi en vecht

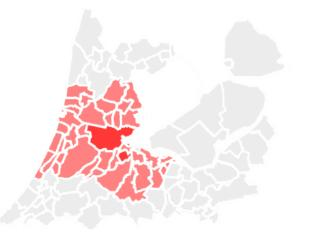


### Sectoral regional collaborations & stress

DPRA Werkregio Amsterdam



Deltaprogramma Centraal-Holland



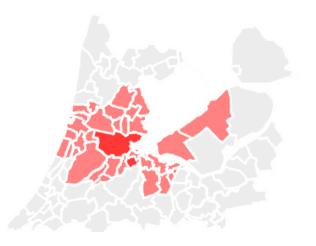
#### NOVEX Noordzeekanaalgebied



#### NOVEX Groene hart



NOVEX MRA & Metropoolregio Amsterdam



### Modern water management

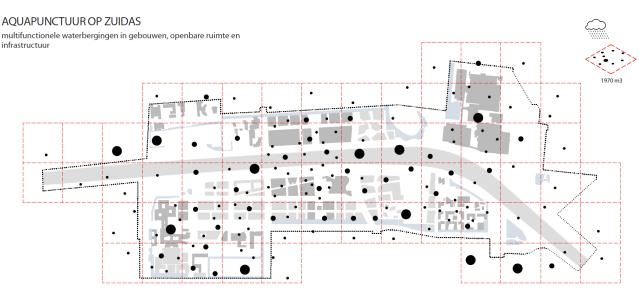
- Right water (quality and quantity)
- Right place (context and functions)
- Right time



• Small scale and finely meshed solutions:

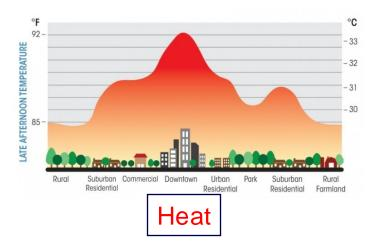


### Sponge City, BGI, Aquapuncture & Amsterdam Micro water management Rainproof



### National Delta Program -Scope Deltaplan Spatial Adaptation



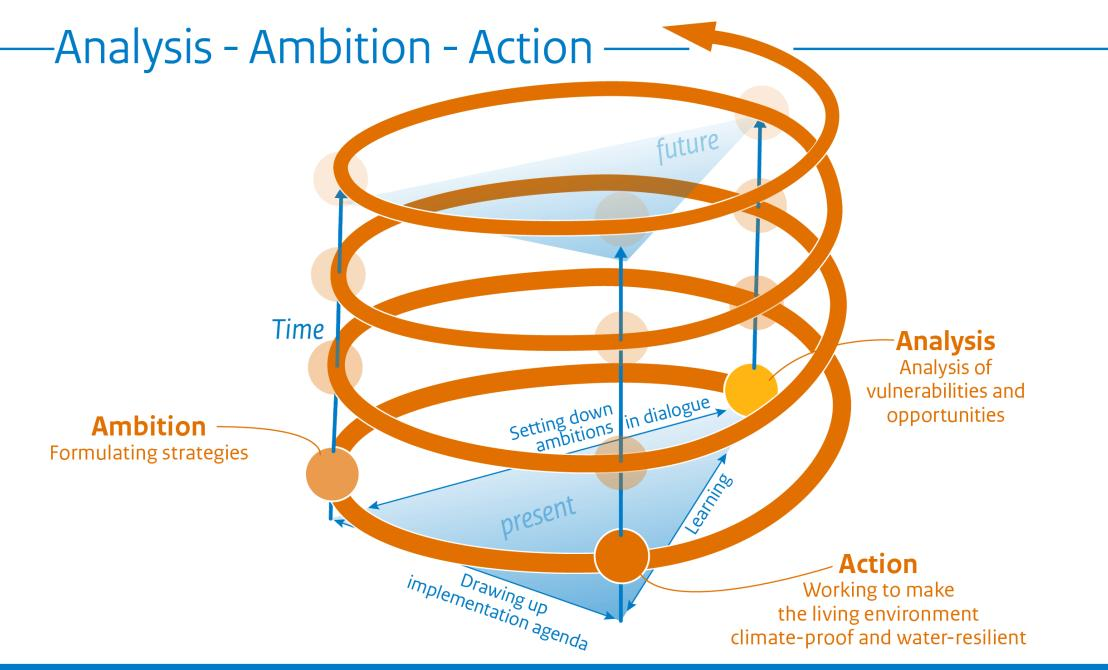






Water-resilient and climate-proof spatial planning in the Netherlands

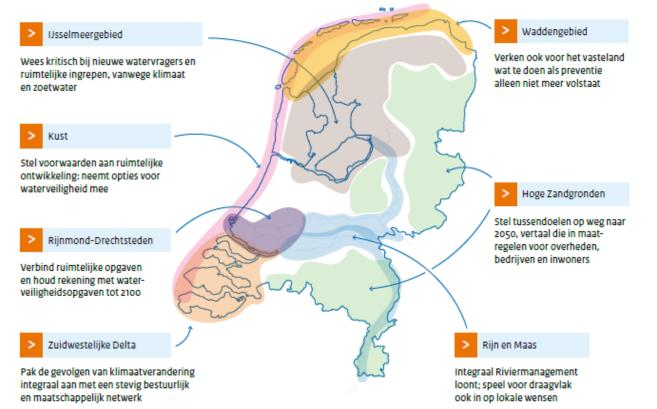




Methodology of the long-term and systematic address of water logging, heat stress, drought, and the impact of coastal and urban flooding

#### Centraal Holland new area in National Delta program since 2024

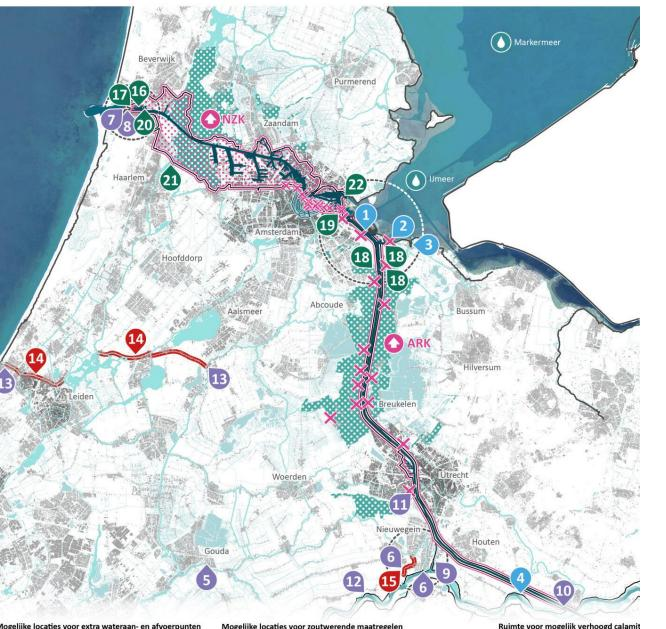
#### Nu al anticiperen op de grote wateropgaven na 2050







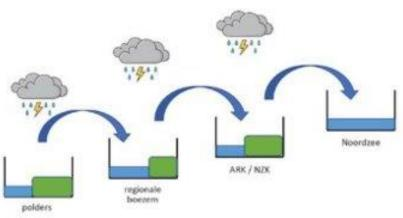
#### Noordzeekanaal - IJ - Amsterdam-Rijnkanaal



- + ARK-NZK is umbilical cord with direct relations to Lek, Noordzee and IJsselmeer
- + Gravitational discharge/pump IJmuiden main route excess water
- Thin margins waterlevel ARK-NZK:
   10 cm -> wafer-thin layer of water is inadequate buffer in the event of excess water
- + From 2050 more vulnerable (no gravitational discharge) due to SLR



### Stressed under extreme large scale rainfall



Afroer is beperkt: meer afvoeren dan de maximale afvoercapaciteit kan niet.



Het regent soms harder dan uit het gebied kan worden afgovoerd.



Overtollig water moet dan in het systeer worden geborgen. Dat kan door: • Stiging waterpellen • Bergingsgebieden

waterschap amstel gooi en vecht

#### NZK-IJ-ARK-system: Fresh water dependency





Salinization through shipping and climate



Raising freshwater demand, dropping availability

ARK



Drought



Damage through soil subsidence

#### Spatial measures flooding Poldersystem



- Every polder needs additional storage capacity
- Low lying areas are not always preferred, localized challenges



10% laagste delen per polder\*

#### Polders



Droogmakerijen>50% stedelijk gebiedPolders>50% stedelijk gebied

### Waterschap amstel gooi en vecht

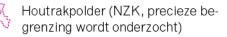
### Robustness main discharge system demands additional storage

- Deeper areas can facilitate larger storage capacity
- Distance to the main water sytem is an issue
- Gebied afwaterend op ARK/NZK Stedelijk gebied

#### Bestaande bergingsgebieden

- Ronde Hoep (Amstelboezem)
- Haarlemmermeer (Boezem Rijnland)
- De Druppels (Boezem HHNK)

#### Potentieel nieuwe bergingsgebieden

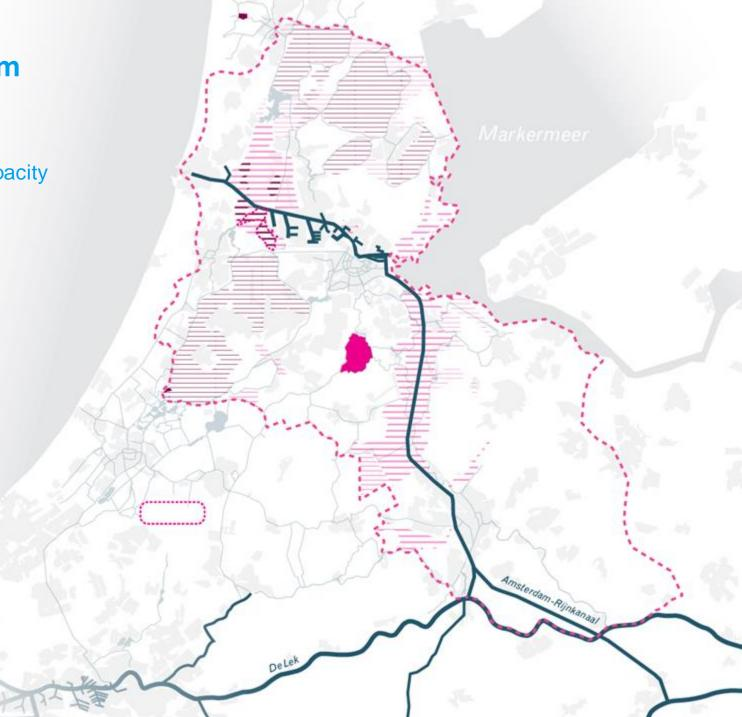


Potentieel gebied nieuwe bergingsruimte (Boezem Rijnland)

#### Kansrijke gebieden op basis van criteria voor realisatie van bergingen/overloopgebieden<sup>1</sup>



Direct aan ARK/NZK (ondiep) Direct aan ARK/NZK (diep) Aan boezemsysteem (ondiep) Aan boezemsysteem (diep)

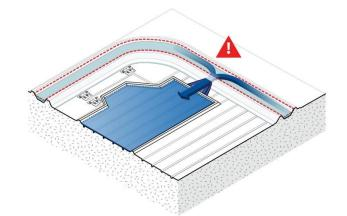


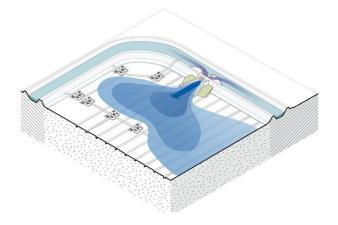
#### **Examples of Boezem attached Storage**



Ronde Hoep 'Emergency overflow area'







waterschap amstel gooi en vecht

#### **Examples of Boezem attached Storage**

#### Haarlemmermeer ca. 1/15 year

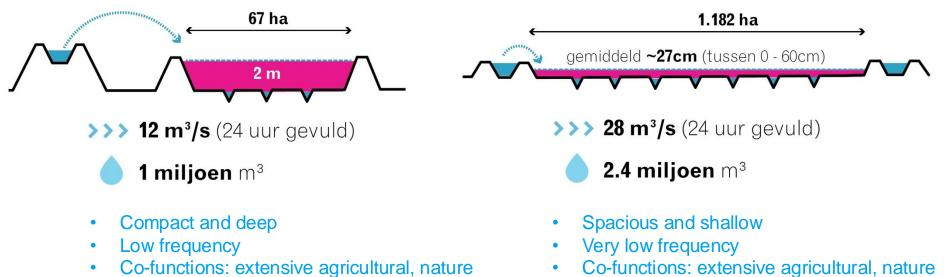
#### Ronde Hoep ca. 1/100 year



#### **Examples of Boezem attached Storage**

Haarlemmermeer

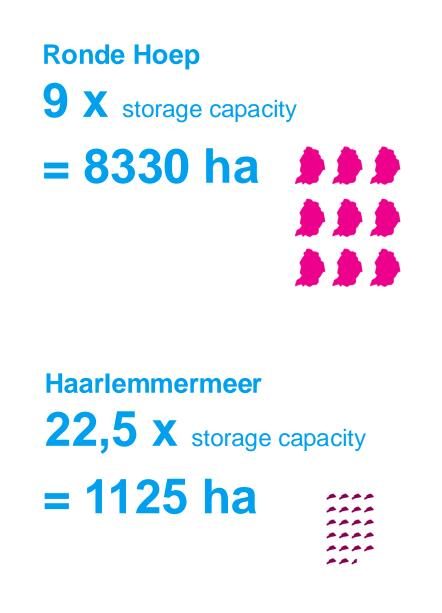
#### **Ronde Hoep**

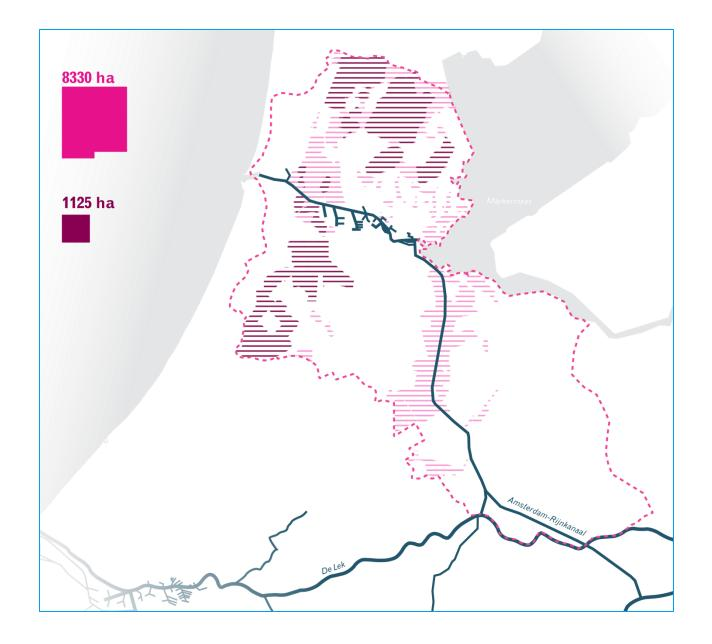


Ownership: acquired

• Ownership: unchanged







waterschap amstel gooi en vecht

#### Stacking of challenges: - Every polder has a storage task

- 1. Polders along NZK: peak storage task + retention task
- 2. Polders with salinization: retention task + saline seepage task: measures such as flexible water level management can limit retention capacity.
- 3. Deeper polders in Vecht lake area: seepage from surrounding peat and lake areas

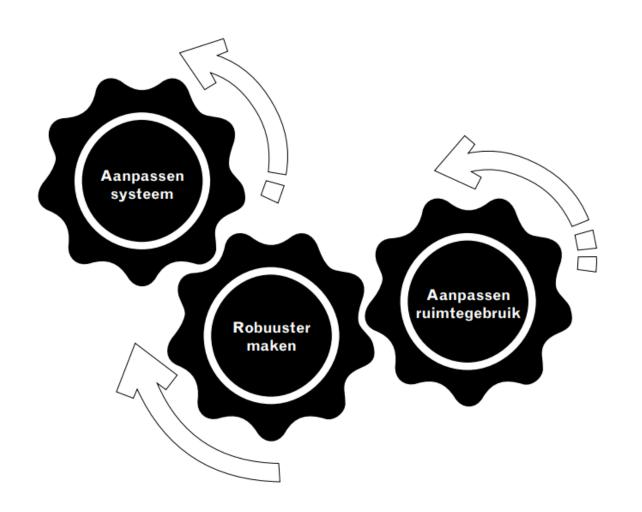
Noord-Holland

Utrecht

- 4. ARK/Lek: possibly major infrastructural task extra pumping station + supply/discharge canal between ARK and Lek
- 5. Peat land: dilemma preventing soil subsidence vs water demand, both inner-city (due to foundation damage) and in the peat meadow area (due to peat oxidation), possible reduction of storage capability
- 6. Inner dune edge: better use of freshwater seepage, demand limitation
- 7. Drainage areas with a lot of paving: limited space for extra storage
- 8. Water storage around ARK: task for decision-making on water storage areas that relieve ARK plays a role in the short term.

#### Waterchallenges Centraal Holland

Water and spatial planning in the mix (and + and + and + and)



#### Everything is needed:

- Every city as a sponge
- Every polder has a (spatial) task
- Relieving the Boezem system
- "Airbags" (large-scale water
  - storage) needed
- More drainage options needed
  - for the Main Water System

## Water and soil as guiding principles

2022 National policy letter

- 9 principles
- 33 structural choices

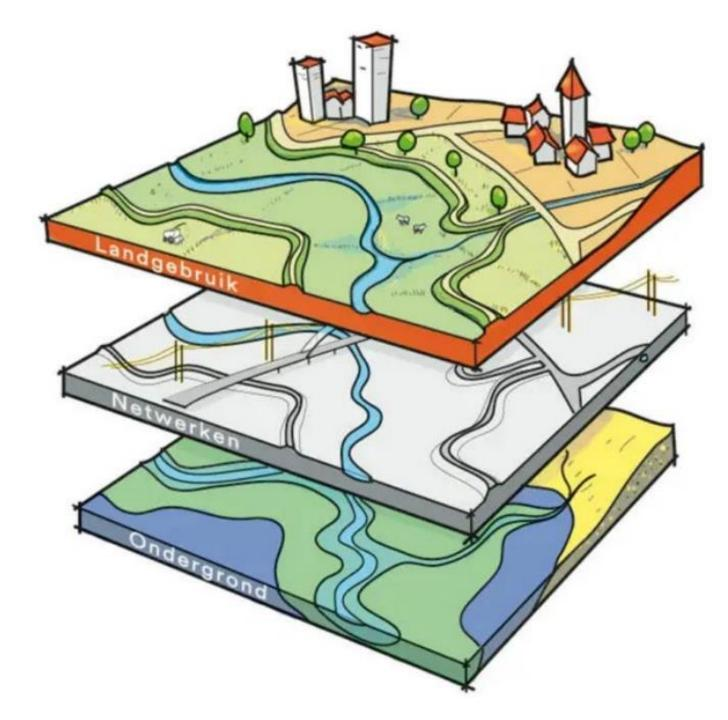
Essence: *function follows water* (instead of water follows function)

no more passing on problems to:

- next generations
- other systems or areas
- from private to public

2024 Ambitions reduced

Waterschap amstel gooi en vecht



### Feasibility map developments

#### Based on:

- 6 theme maps
- 18 sub maps

waterschap amstel gooi en vecht



### **6 Thematic maps**



#### Soil subsidence

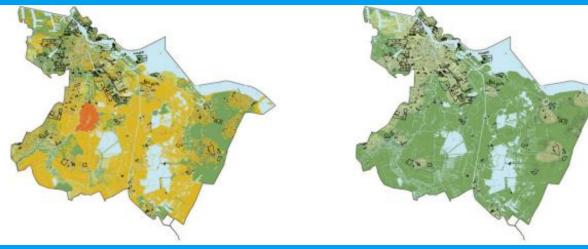
#### (ecological and chemical) water quality

flood risk

drought and sweet wateravailability

- 🕢 Geen extra opgave vanuit bodem, water en klimaatverandering (Ja)
- Bodem, water of klimaatverandering vraagt om aanvullende eisen (Ja, mits)
- G Bodem, water of klimaatverandering vraagt substantiële inspanning (Ja, mits)
- D Een ontwikkeling of landgebruik legt een claim op de toekomst (Nee, tenzij)
- Ontwikkeling op waterhuishoudkundige infrastructuur is niet wenselijk (Nee)

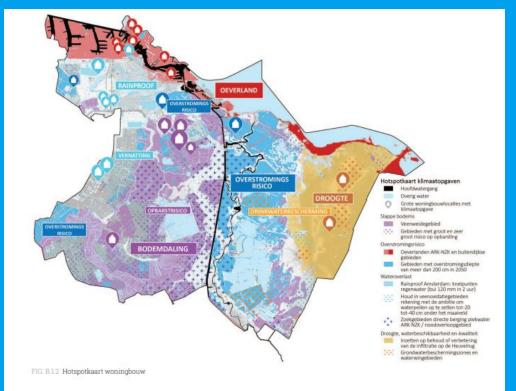


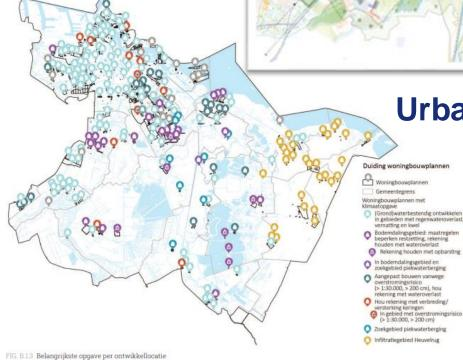


flooding

heat stress

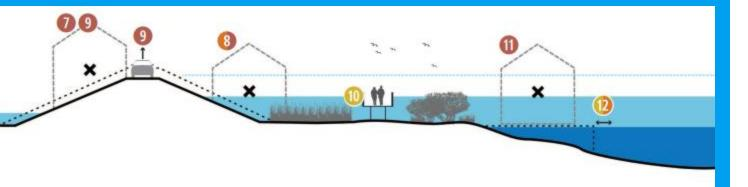
### Hot spot / assessment maps development locations

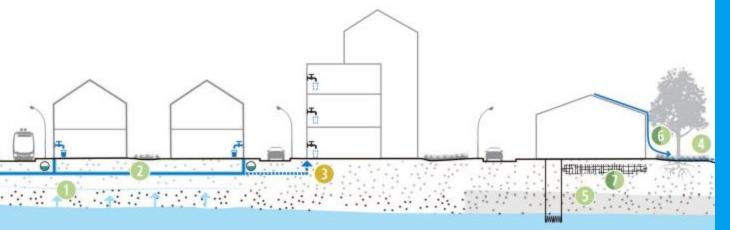




#### Urbanization (2050)

## Action portfolio





#### Ontwikkel bodemdalingsbestendig (voorkom afwenteling kosten in bodemdalingsgebieden)

leidingen:

Een gebouwde ontwikkeling in een gebied met sterke bodemdaling of zetting wentelt mogelijk af op de toekomst en het publieke domein (via kosten voor beheer of peilindexatie). Zorg dat er een goede kosten-batenanalyse wordt gemaakt waarin voor de levensduur van de ontwikkeling de haalbaarheid van maatregelen die de restzetting reduceren wordt verkend. Is er geen sluitende businesscase, heroverweeg dan de locatie.

Bodemdal	lingsbestend	lia	bouwen
Doueinua	ungabeatent	шy	Douwen

Bodemdalingsbestendige infrastructuur

Meebewegen openbare ruimte

B Houd in het ontwerp van tuinen

en openbare ruimte rekening met

bodemdaling en steeds beperktere

drooglegging.

• Zorg voor bouwmethoden die de restzetting beperken zoals een goede fundering, lichte materialen en waterdichte vloeren. •

• Ontwikkel niet in gebieden met een groot risico op opbarsting of doe dit met innovatieve technieken, zoals drijvend bouwen of bouwen op palen. • O O Ook de aanleg van vlakvormige waterbergingen brengt risico's met zich mee. Fundeer wegen indien nodig

Gebruik lichte ophoogmaterialen zoals:
 EPS ()

— (lokaal) granulair materiaal 💷

Kies voor bodemdalingsbestendige

oodemdanngsbestendige

flexibele buizen bestaande uit
 gefundeerd
 ophoodbare

 versterkte leidingen (drie keer dikker en groter dan normaal)

- het aanleggen van infiltratiedrains ()
- Voorkom zettingsverschillen bij
- kruisingen van nutsvoorzieningen met waterstaatskundige infrastructuur (zoals duikers).

waterrobuuste beplanting 
 waterrobuuste tuinen 
 wateropvanggebieden 
 microhoogtestrategie

— gefundeerde hogere paden 🛽

ophoogbare trottoirs ()

Neem eventuele extra kosten voor beheer en onderhoud mee in de exploitatiekosten (levensloop)



is in a an archive in a sine double fin a an archive in a location is in a an archive in a location in a sine a

### **The Environment and Planning Act**

- Since 2024 replacing 26 laws (decade in the making)
- Decentralisation and regionalisation
- Challenging for young policy field Climate adaptation
- Bottom-up creation of new collaborations
- MRA leading

waterschap amstel gooi en vecht





### Vision development and backcasting

- Scenario development and adaptive pathways
- Transformative water management
- Spatial transitions en restructuring of NL









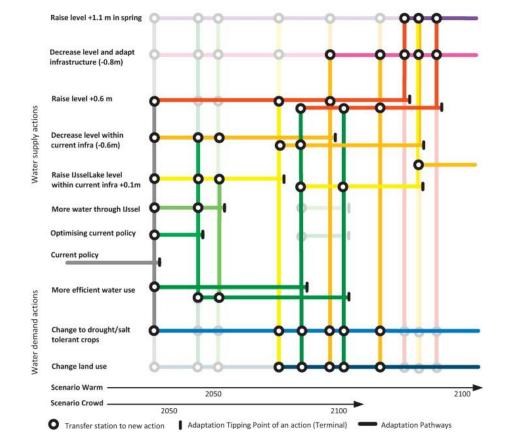






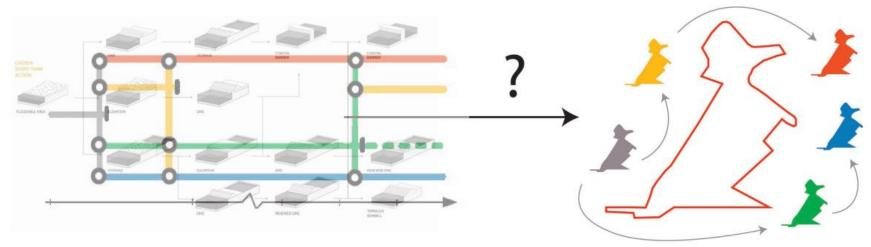


### Adaptive policy pathways framework



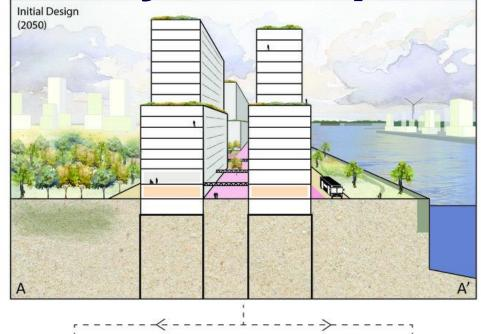
#### From policy abstractions

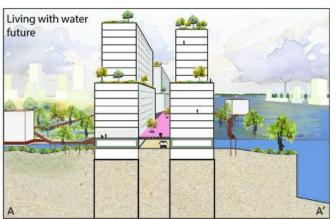
to a spatial translation




#### waterschap amstel gooi en vecht


# Spatial Adaptive Pathway Principles



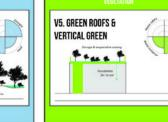












TIME

Actors:

Monitoring:

Central

Integral

Region

Robust

Collaboration

Public-

Realisation: 2-4 years

public private civil

local regional national

periodi

Payback

period:

Sectors:

Policies Public Inves


Private investme

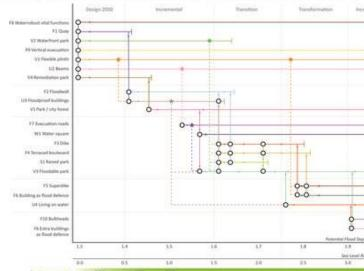
Regulations/agreements needed


water management

spatial planning

>20 years

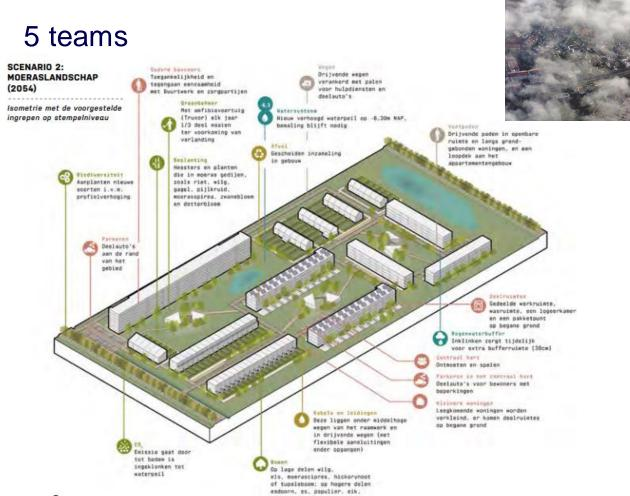






## Water machine

#### Stad x Klimaat – BNA





#### HET GEBOUW ALS WATERMACHINE

ONDERZOEK NAAR DE ROL VAN CORPORATIEWONINGEN IN DE KLIMAATADAPTATIEOPGAVE

#### AMBITIENIVEAU L

Grote investering
 Geen terugkomgarantie bewoners
 Sloop en nieuwbouw
Bijna al het regenwater wordt, al dan
niet gerecycled, ingezet voor extra
woonkwaliteit.

1



3. Water van 'vuil' bassin wordt met hydralooptechniek grijs gemaakt (bassin C). 4. Water uit bassin A wordt gebruikt om te douchen en te wassen. 5. Water uit bassin C, wordt gebruikt

voor toiletten en groen. 6. Gebruikt douchewater wordt gereinigd en komt terecht in bassin C.

#### AMBITIENIVEAU M

• Aanzienlijke investering • Bewoners tijdelijk uithuizig • Grondige renovatie

Een aanzienlijke stroom regenwater wordt in en om het huis benut.



1. Een schuin dak met pv-cellen brengt het water naar een groenblauw dak.

 De lucht wordt gekoeld met verneveld regenwater.

3. Water(ver)val door verticale tuin, opslag in ondergrondse tanks.

4. Grijswater uit tanks wordt gebruikt voor toiletten en groen.

5. Bij een volle tank loopt het water over naar de regentuin of wadi.

6. De wadi en regentuin kunnen ook water van straat opnemen.

# **MRA - Resilience by Design**



Calcareous sandy soils (Kalkhoudende zand) Limeless sandy soils (Kalkloze zandgronden) Sea clay soils (Zeekleigronden) Podzol grounds (Podzolgronden) Defined associations (Gedefinieerde associaties) Thick honorary grounds (Dikke eerdgronden) Peat soils (Veengronden)

Beverwijk

Haarlem

Dull grounds (Moerige gronden)

#### POPULATION DENSITY

0 - 72 per km2 72 - 189 per km2 189 - 767 per km2 767 - 3817 per km2 3817 - 28154 per km2

#### DEVELOPMENT TYPE

 Clay Polder - Greenfield (Housing, water, floating housing, forest for wood buildings, CO<sub>2</sub> fixation, agriculture

 Artificial Hotspots (Highrise, multilayered, technical green + water)

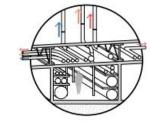
 Sandy Coast - Transformation "Work" (Housing, vital functions, relations to sea, safety, nature, drinkable water)

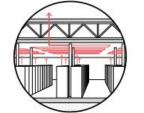
 Peatland areas - Transformation "Wonen" (Water, nature, recreation, CO<sub>2</sub> fixation, extensive agriculture)





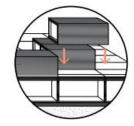


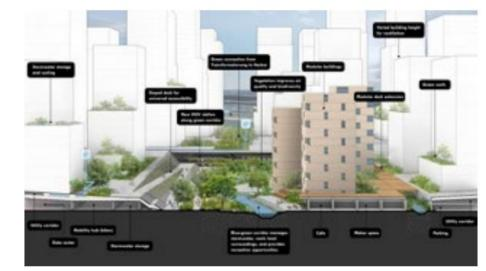




2020







# Elevation strategy Amsterdam

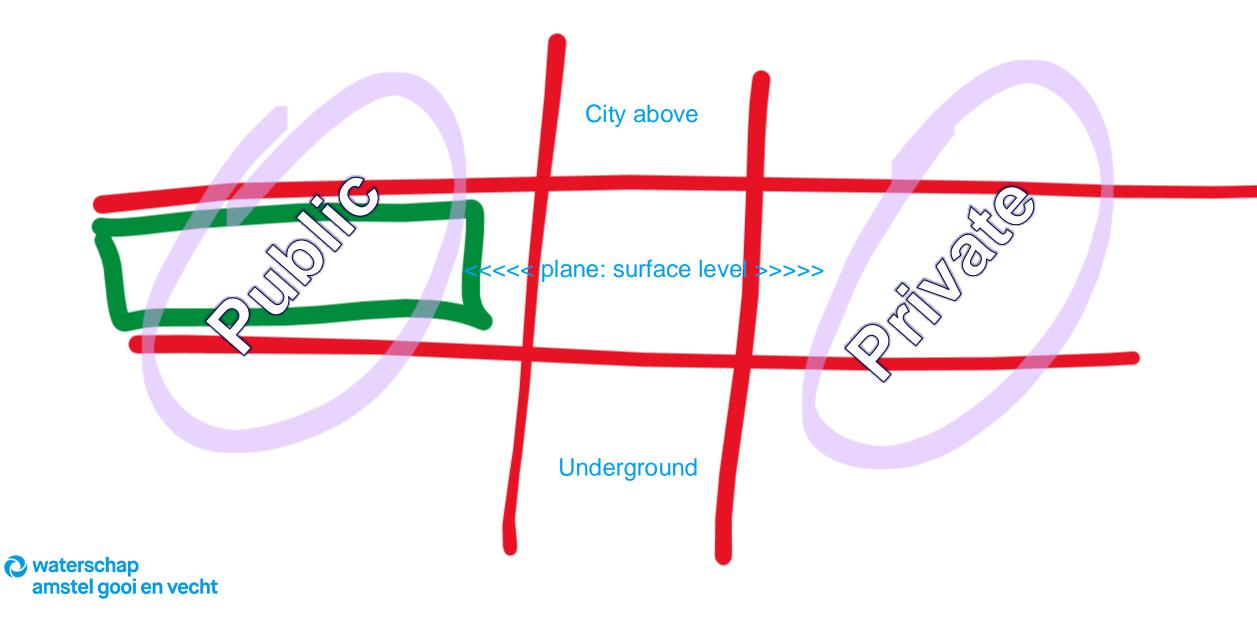
Z-focus in the urban landscape

Kasper Spaan

Waterschap amstel gooi en vecht



### **Development Elevation strategy Fase 1**

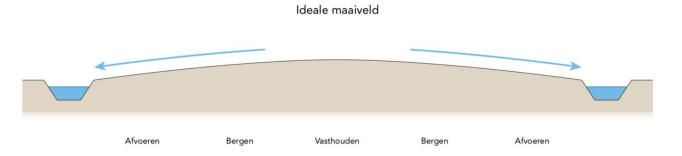


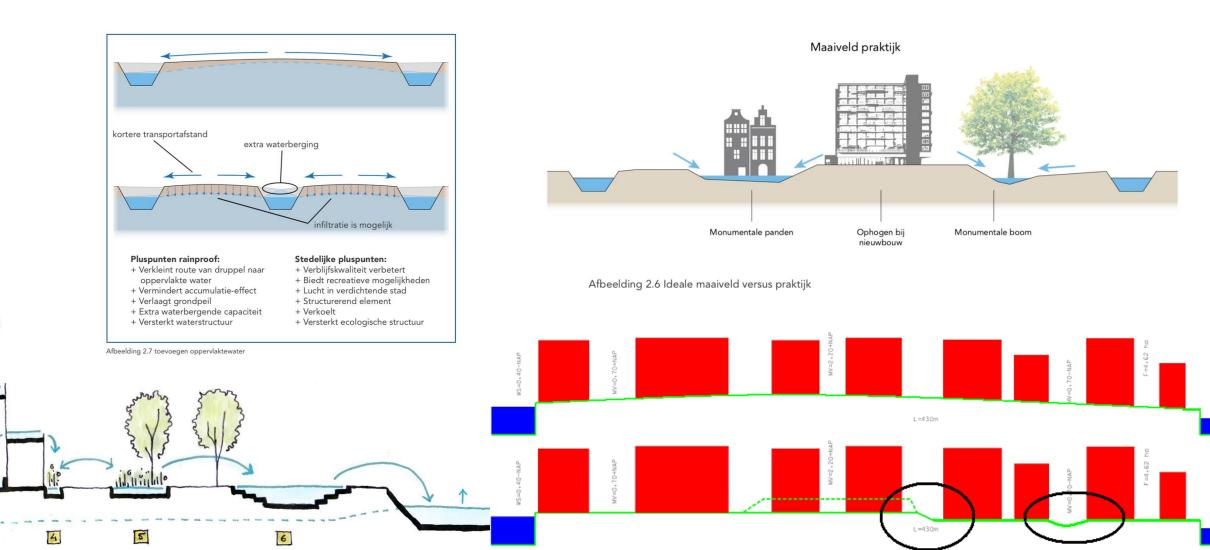
# Fixing and guiding elements

1

2 3

. 0





# What is an Elevation strategy?

- An approach that creates coherence in height
- measurements in policy frameworks, spatial
- planning products and development processes with
- impact on different scale levels in space and time.
- With the aim of implementing plans and decision-
- making that leads to a climate-adaptive city.



# **RAINPROOF** WEERPROOF



### **COMMUNITY MANAGEMENT IS KEY**

KASPER SPAAN

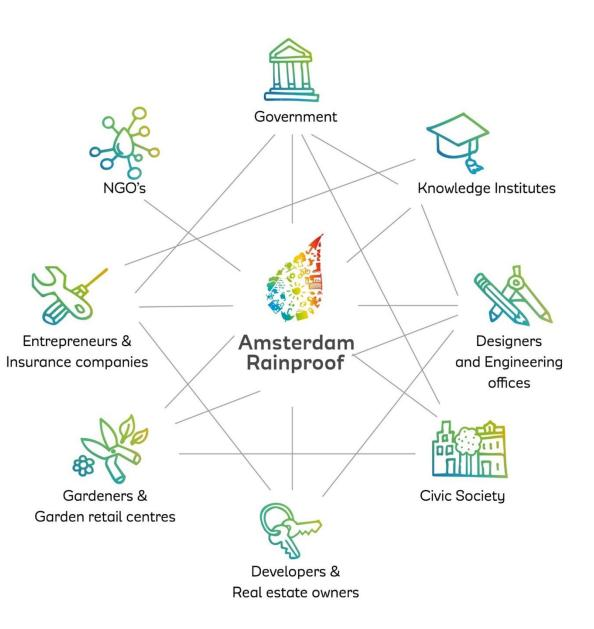


## NETWORK BASED APPROACH

- Since 2014 2 years and extended
- Main focus: climate adaptive city 2050
  - Creating awareness
  - Connecting partners through community management
  - Autonomous entity
  - Mainstreaming private and public domain
  - Sponge City concept
  - Visible projects

WEERPR Stroi en vecht

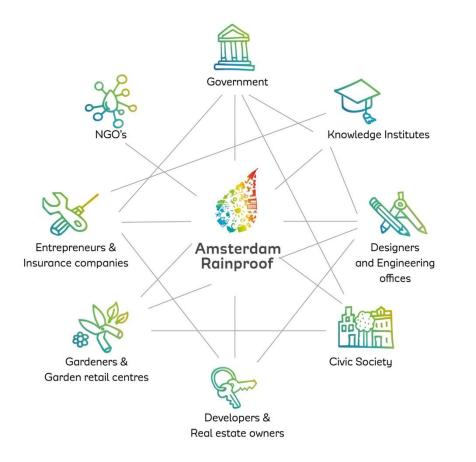
• Program Climate Adaptation Amsterdam (since 2019)



#### **Ouderkerk Rainproof**



elke druppel telt



# Amsterdam WEERPRCFF



## Blue-green roofs



waterschap amstel gooi en vecht

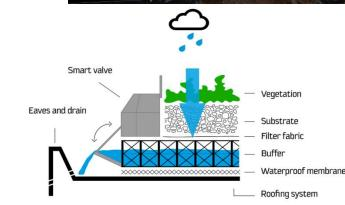
### Polderroof (2013) @ Old School



- Question: "When is a green roof blue?"
- Realisation summer 2013 with GBC Zuidas, De Dakdokters, Waternet, Municipality of Amsterdam
- Waterpermit Regional Waterauthority for quantified waterstorage
- From green to blue: Substantial water storage on flat roofs (60 - 100 mm)
- Creating value through water on the roof
- Innovation: Valves for water level control
- Magnet for other functions: bee hives, solar panels, office cubes,





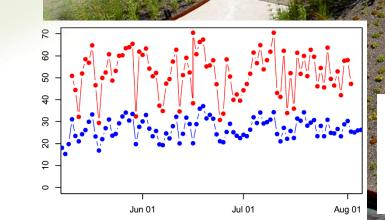






### **Polder Roof Old School Spin-off**

- Water neutral building envelope
- Smart & dynamic micro water management through decision support system (DSS) – Public role on private property
- •
- Project Smart Roof (2017-2019): Scientific research on quantified cooling power and water availability on the CO State S
- •
- combination red – yellow – green: National Roof Plan
- Smart blue-green roofs are suitable to reduce heat and balance droughts and extreme precipitation
- Water availability is the key to a biodiverse living green (roof) ٠ landscape
- Framework Multifunctional roofspace + <u>RESILIO</u>



approach

NATIONAAL

DAKENPLAN

# CONCEPT OF ADAPTY




# CASE ADAPTIVE ARCHITECTURE

- Complexity and uncertainty dominant in current society
- Integral challenges & stalled processes
- Building for the unknown future...

New instruments in development:

- Decision Making Under Deep Uncertainty
- Adaptive Pathways policy development

### Adaptivity is key





# ADAPTIVITY IS ...

Moldable Timeless Broad Horizon Resilience Limitless Multi-dimensional Fitness

IS NOT: Raising the Bar Finding a new standard Stronger and bigger





# **MULTISECTORAL ADAPTIVENESS**

Adaptive DESIGN Adaptive FINANCE Adaptive PATHWAYS Adaptive ARCHITECTURE Adaptive DEVELOPMENT Adaptive INFRASTRUCTURE Adaptive GOVERNANCE





## New culture on development / design / urbanization in coherence with future water management

• From feasible to adaptable

- No turnkey delivery real estate but with adaptability manual
- Short response time: modularity, temporary
- Initially address smart, cheap and flexible choices in design
- Elevation strategy for coherence in Z: 2D > 3D > 4D ...

Waterschap • Can we pre-invest or do we bear the costs afterwards? amstel gooi en vecht